

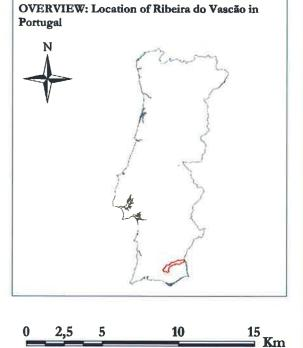
Ramsar Wetlands Information Sheet of Vascão River Annex II

"Ribeira do Vascão"

Map 1 - General view of the Site




Roads - -





This map was conceived as an integral part of the application of Vascão River as a Ramsar Site. Administrative limits and surface runoff by Agência Portuguesa do Ambiento

Map produced by Joana Verissimo, 2011.



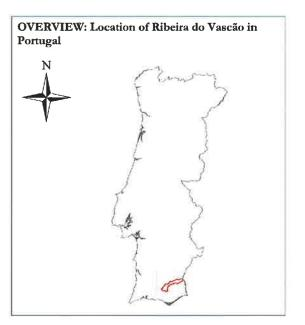
Ramsar Wetlands Information Sheet of Vascão River Annex III

"Ribeira do Vascão"

Map 2 - Satellite image of the Site

Legend

Boundaries of the Ramsar site



0 2 4 8 12 Kn

Scale 1:125.000

This map was conceived as an integral part of the application of Vascão River as a Ramsar Site. Satellite image from ESRI Imagery World 2D; Administrative limits by Agência Portuguesa do Ambiente.

Map produced by Joana Verissimo, 2011.

