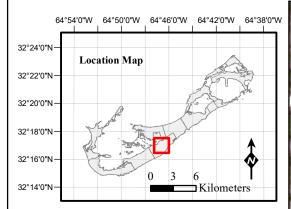
Paget Marsh

Paget, Bermuda



Site Number: GB990

Coordinates: 32°17′5″N, 64°46′34″W

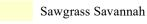
Site Area: 11.647 hectares

Site Description:

The largest surviving remnant of Bermuda's pre-colonial swamp forest inclusive of marshy savannah, mangrove swamp and peat marsh forest showing all its stages of ecological succession. The endemic palmetto, endemic sedge and endemic cedar occur on the site.

Legend





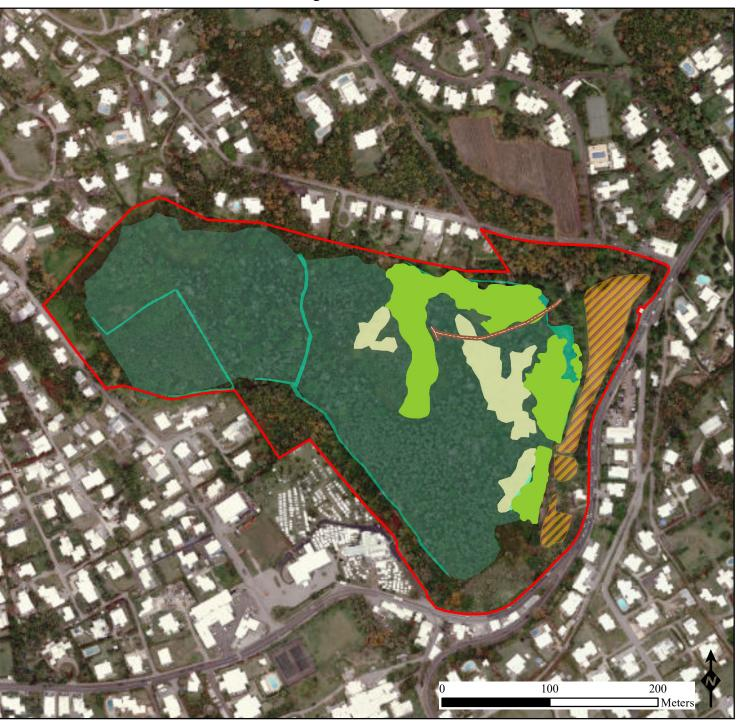
Peat Hammock Forest

Boardwalk

Data Sources: Bermuda Department of Environment and Natural Resources

Aerial Source: Bermuda Department of Public Lands and Buildings © 2012

Produced: April 2023; Dan Dickinson *GIS Mapping Analyst; DENR*



The Government of Bermuda makes no claim regarding the accuracy of the information extracted from or depicte in the dataset and expressly disclaims responsibility for any damage or liability that may arise from the use of this dataset.

ALL DATA IS PROVIDED "AS IS", WITH ALL FAULTS, AND WITHOUT WARRANTY OF ANY KIND, EITHER EXPRESSED OR IMPLIED WHETHER UNDER STATUTE OR AT COMMON LAW.